



DRIVERS ROUTE KNOWLEDGE DIAGRAMS

CHATSWOOD TO EPPING LINE

CHATSWOOD

LADY GAME DRIVE SERVICE FACILITY

NORTH RYDE

MACQUARIE PARK

MACQUARIE UNIVERSITY

EPPING

THE CHATSWOOD TO EPPING LINE IS TEMPORARILY CLOSED AND WILL FORM PART OF THE SYDNEY METRO UPON REOPENING.

Effective Date: October 2018

Version: 4.17

Explanatory Notes:

Navigate to your area of interest via the station index or by using links created in Adobe bookmarks.

This document is approved for route knowledge only.

Do not use these diagrams for any safety related purpose without validating the information against a controlled source or in the field.

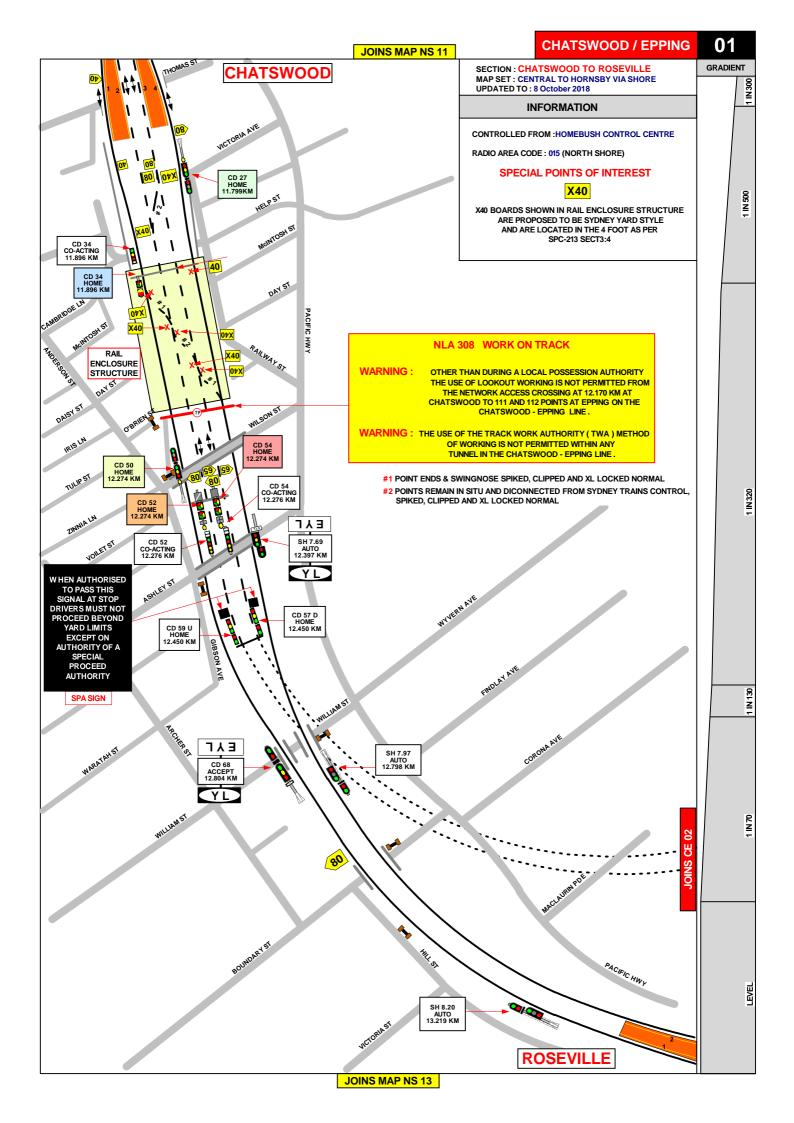
Information in these diagrams is uncontrolled.

Please report any updates to gis.support@transport.nsw.gov.au



Copyright: Sydney Trains **Ownership:** Geospatial Services, Enterprise Asset Systems

Location: TRIM Record No.D2015/584



| SIGNAL | DESTINATION | INDICATION | |
|-----------------|---------------------------------|------------|--|
| | No.3 PLATFORM (M) | - | |
| CD 15 | No.4 PLATFORM (M) | - | |
| | No.3 PLATFORM (S) | 3 | |
| | No.4 PLATFORM (S) | 4 | |
| SIGNAL | DESTINATION | INDICATION | |
| | DOWN SHORE (M) | - | |
| CD 27 | DOWN CHATSWOOD-EPPING (M) | - | |
| 0021 | DOWN SHORE (S) | DS | |
| | DOWN CHATSWOOD-EPPING (S) | DE | |
| SIGNAL | DESTINATION | INDICATION | |
| | DOWN SHORE (M) | м | |
| | DOWN CHATSWOOD-EPPING (M) | - | |
| | UP CHATSWOOD-EPPING (M) | UE | |
| CD 29 | DOWN SHORE (S) | DM | |
| | DOWN CHATSWOOD-EPPING (S) | DE | |
| | UP CHATSWOOD-EPPING (S) | UE | |
| SIGNAL | DESTINATION | INDICATION | |
| | DOWN SHORE (M) | DS | |
| | DOWN CHATSWOOD-EPPING (M) | DE | |
| CD 33 | UP CHATSWOOD-EPPING (M) | UE | |
| | DOWN SHORE (S) | DS | |
| | DOWN CHATSWOOD-EPPING (S) | DE | |
| | UP CHATSWOOD-EPPING (S) | UE | |
| SIGNAL | DESTINATION | INDICATION | |
| CD 34 | No.1 PLATFORM (M) | - | |
| SIGNAL | DESTINATION | INDICATION | |
| 05.00 | No.3 PLATFORM (M) | | |
| CD 38 | 1 | | |
| CD 38 | No.3 PLATFORM (S) | | |
| CD 38 SIGNAL | No.3 PLATFORM (S) | INDICATION | |
| | | | |

| SIGNAL | DESTINATION | INDICATION / CO-ACTING | | |
|-----------------|--|--|---|--|
| CD31 | DOWN SHORE (M) | DS | DS | |
| | DOWN CHATSWOOD-EPPING (M) | DE | DE | |
| | UP CHATSWOOD-EPPING (M) | - | UE | |
| | DOWN SHORE (S) | DS | DS | |
| | DOWN CHATSWOOD-EPPING (S) | DE | DE | |
| | UP CHATSWOOD-EPPING (S) | UE | UE | |
| SIGNAL | DESTINATION | INDICATION / CO-ACTING | | |
| | No.2 PLATFORM (M) | - | 2 | |
| CD 36 | No.3 PLATFORM (M) | - | 3 | |
| | No.2 PLATFORM (S) | 2 | 2 | |
| | No.3 PLATFORM (S) | 3 | 3 | |
| | | | | |
| SIGNAL | DESTINATION | INDIC | ATION | |
| SIGNAL | DESTINATION UP SHORE (M) | INDIC | ATION US | |
| | | INDIC | | |
| SIGNAL CD 52 | UP SHORE (M) | INDIC. | US | |
| | UP SHORE (M) UP CHATS - EPPING (M) | | US UC | |
| | UP SHORE (M) UP CHATS - EPPING (M) UP SHORE (S) | US UC | US UC US | |
| CD 52 | UP SHORE (M) UP CHATS - EPPING (M) UP SHORE (S) UP CHATS - EPPING (S) | US UC | US UC US UC | |
| CD 52 | UP SHORE (M) UP CHATS - EPPING (M) UP SHORE (S) UP CHATS - EPPING (S) DESTINATION | US UC INDICATION | US UC US UC / CO-ACTING | |
| CD 52 | UP SHORE (M) UP CHATS - EPPING (M) UP SHORE (S) UP CHATS - EPPING (S) DESTINATION UP SHORE (M) | US UC INDICATION US | US UC US UC / CO-ACTING US | |
| CD 52 SIGNAL | UP SHORE (M) UP CHATS - EPPING (M) UP SHORE (S) UP CHATS - EPPING (S) DESTINATION UP SHORE (M) UP CHATS - EPPING (M) DOWN CHATS - EPPING | US UC INDICATION US UC | US UC UC /CO-ACTING US UC | |
| CD 52 | UP SHORE (M) UP CHATS - EPPING (M) UP SHORE (S) UP CHATS - EPPING (S) DESTINATION UP SHORE (M) UP CHATS - EPPING (M) DOWN CHATS - EPPING | US UC INDICATION US UC - | US UC US UC / CO-ACTING US UC DC | |
| CD 52 SIGNAL | UP SHORE (M) UP CHATS - EPPING (M) UP SHORE (S) UP CHATS - EPPING (S) DESTINATION UP SHORE (M) UP CHATS - EPPING (M) DOWN CHATS - EPPING (M) | US UC INDICATION US UC - 4 | US UC US UC /CO-ACTING US UC DC 4 | |
| CD 52 SIGNAL | UP SHORE (M) UP CHATS - EPPING (M) UP SHORE (S) UP CHATS - EPPING (S) DESTINATION UP SHORE (M) UP CHATS - EPPING (M) DOWN CHATS - EPPING (M) DOWN CHATS - EPPING (M) UP SHORE (S) | US UC INDICATION US UC - 4 US | US UC UC VCO-ACTING US UC DC 4 US | |

CHATSWOOD / EPPING 01A

SECTION : CHATSWOOD TO EPPING MAP SET : CHATSWOODS STATION UPDATED TO : 8 October 2018

INFORMATION

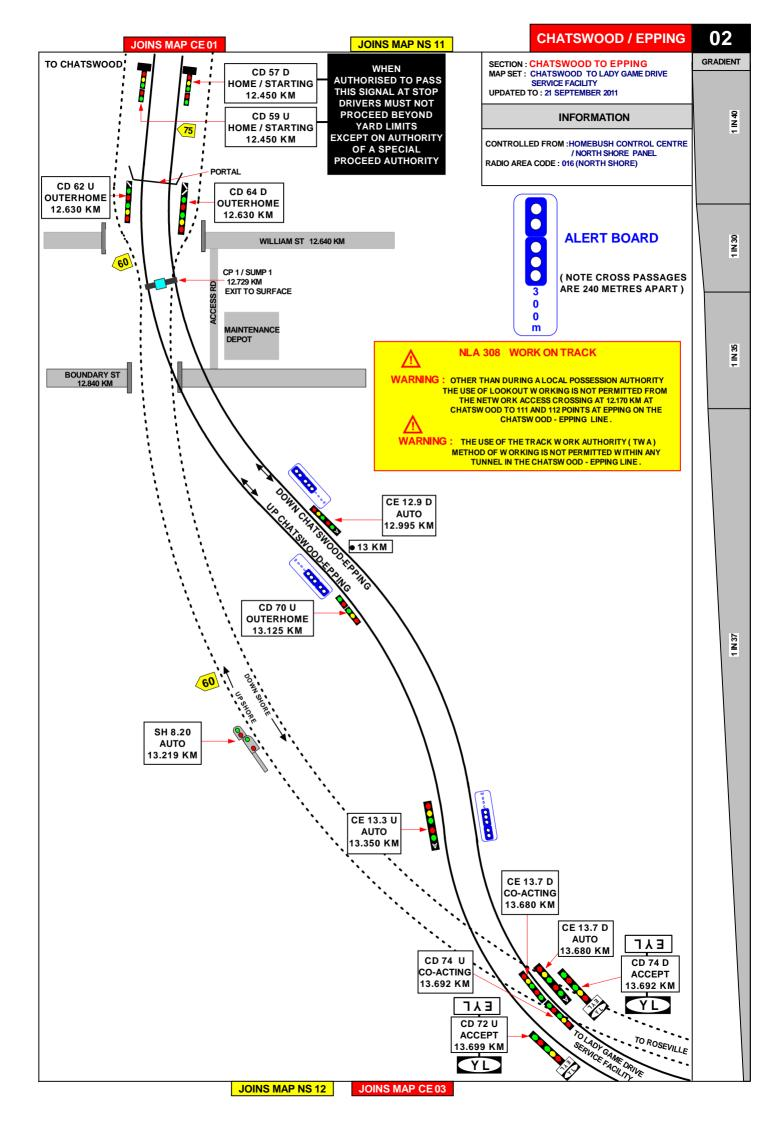
CONTROLLED FROM : HOMEBUSH CONTROL CENTRE

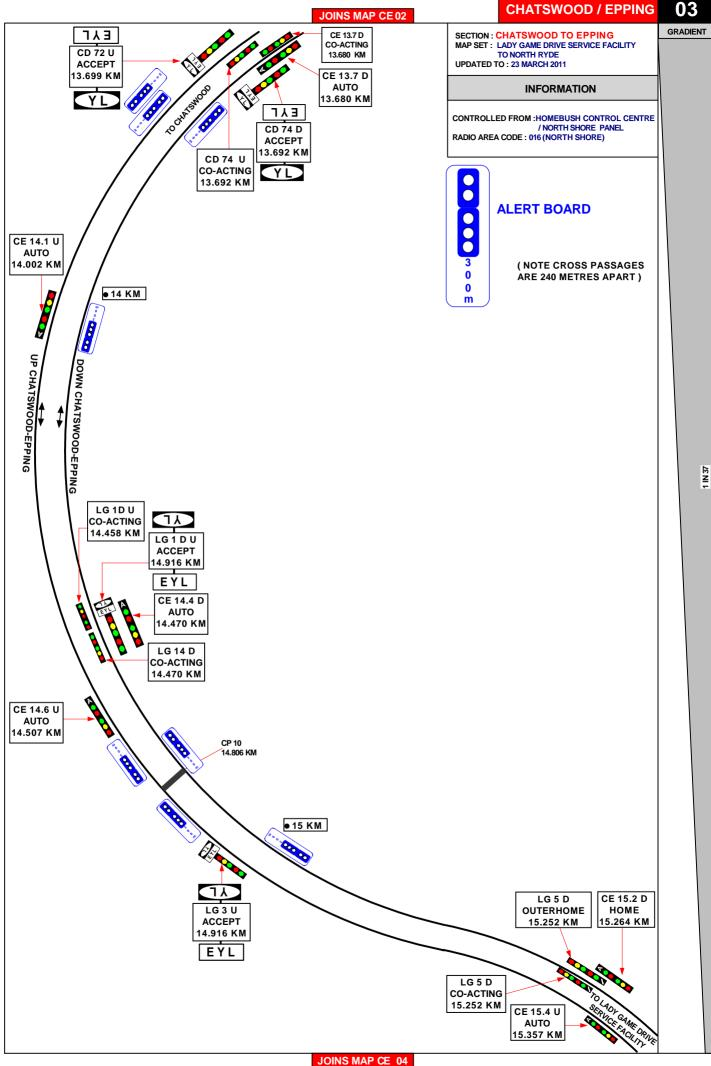
RADIO AREA CODE : 019 (EPPING)

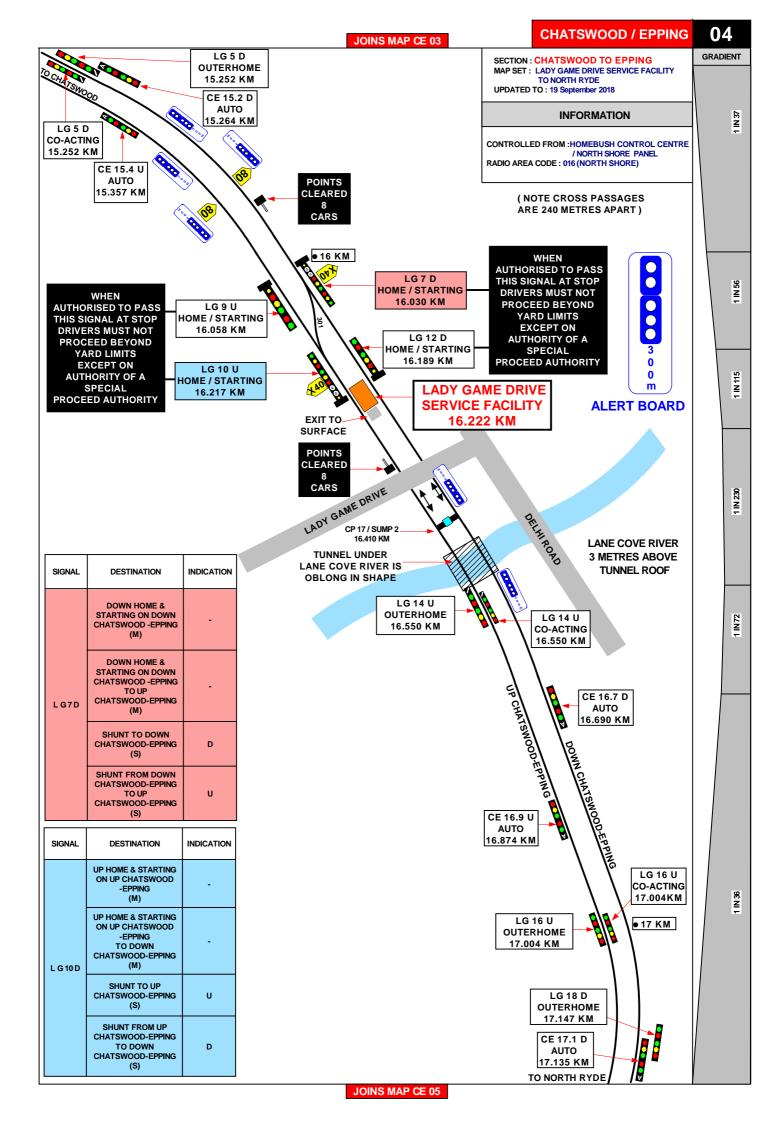
SPA SIGN

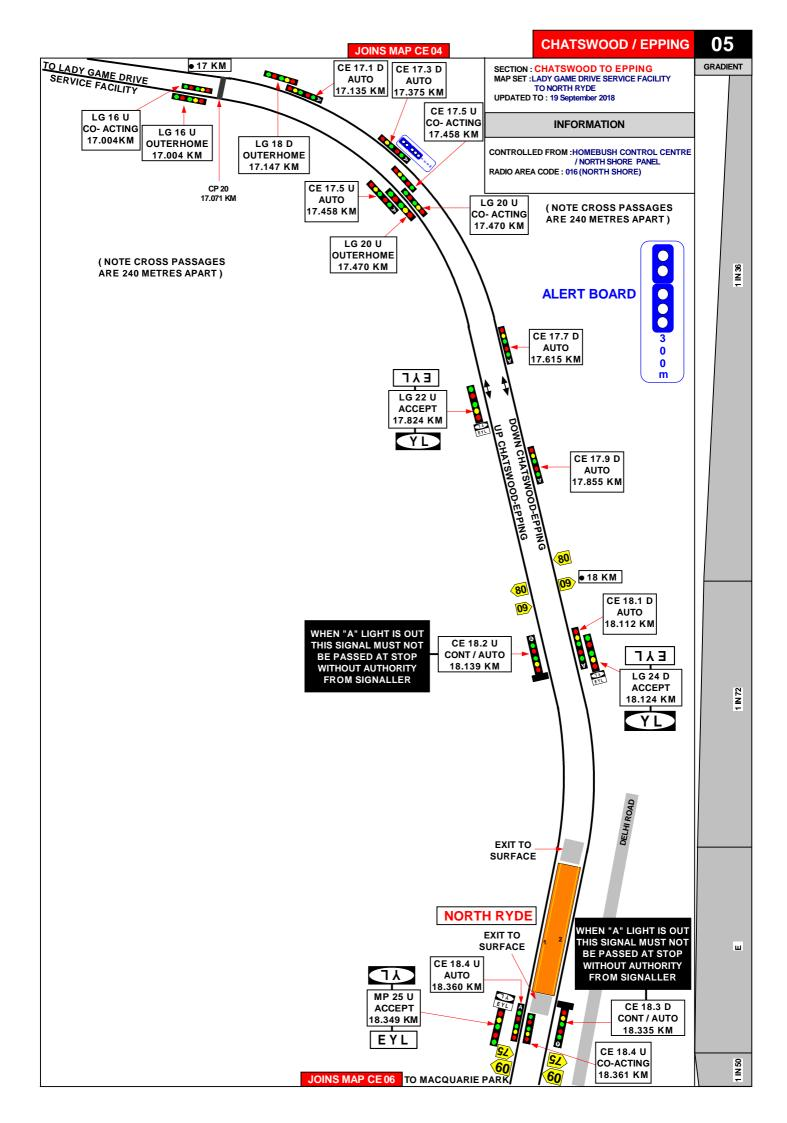
WHEN AUTHORISED TO PASS THIS SIGNAL AT STOP DRIVERS MUST NOT PROCEED BEYOND YARD LIMITS EXCEPT ON AUTHORITY OF A SPECIAL PROCEED AUTHORITY

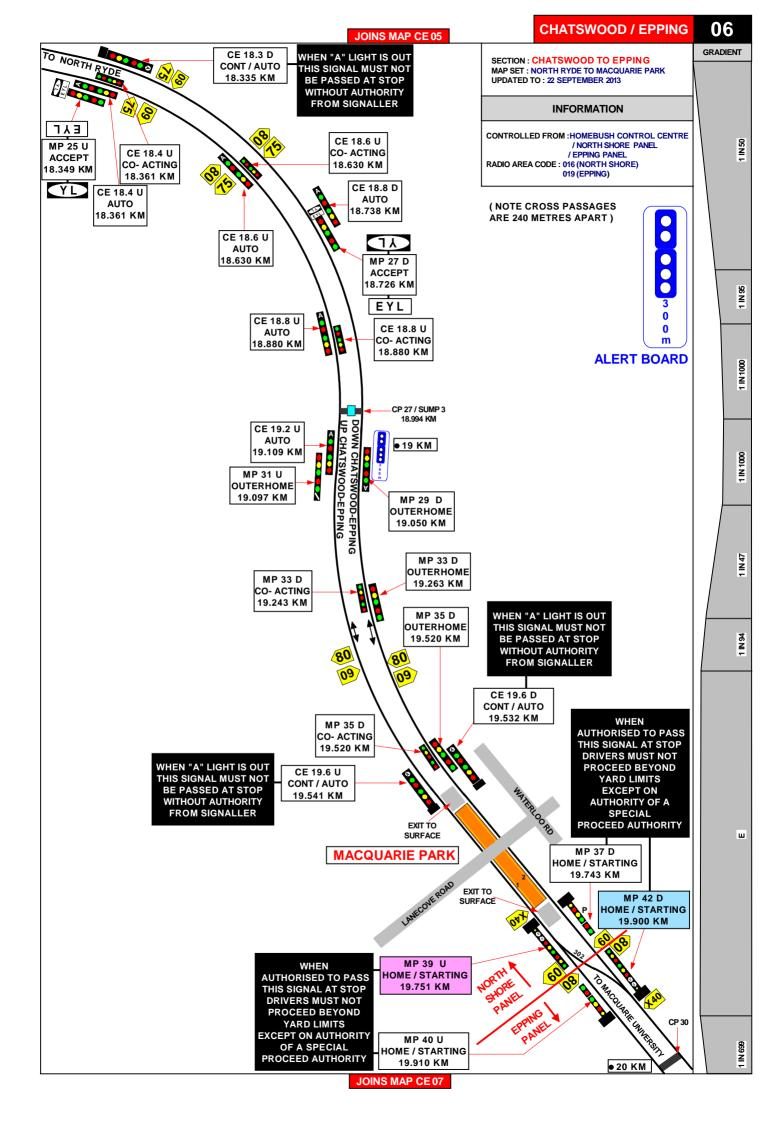
SPA BOARDS ADJACENT SIGNALS CD 57 D AND CD 59 U ON CHATSWOOD TO EPPING RAIL LINK SECTION











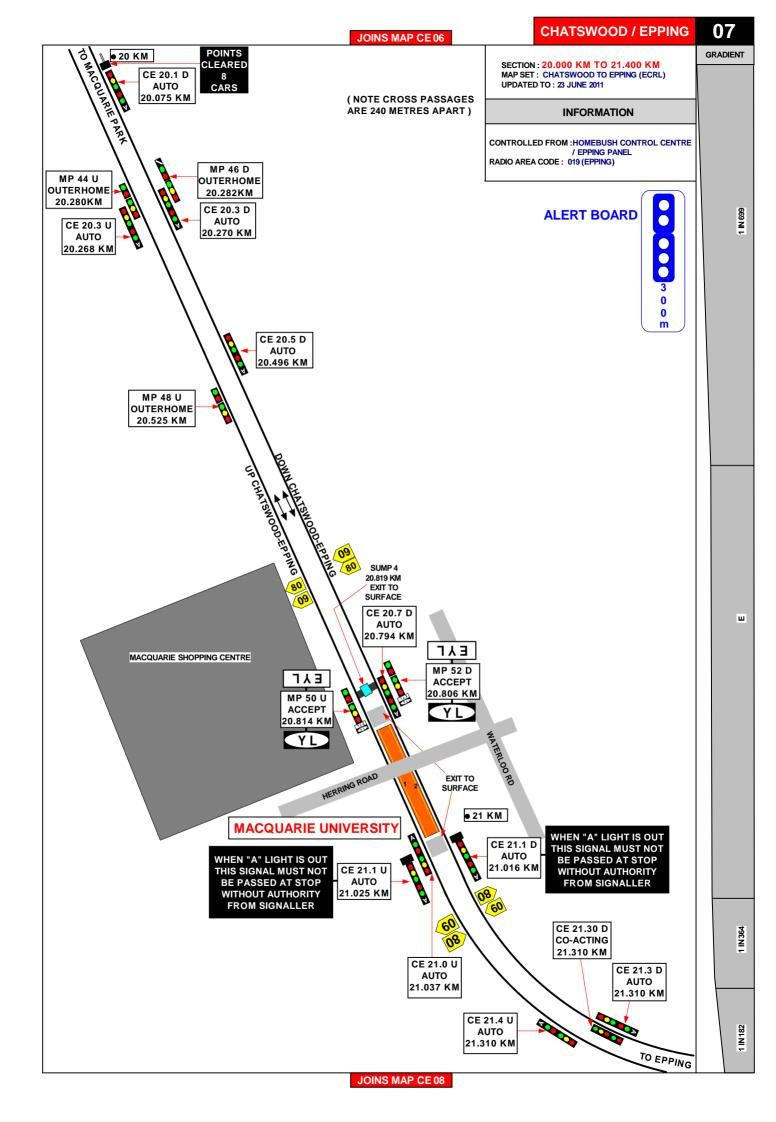
CHATSWOOD / EPPING 06A

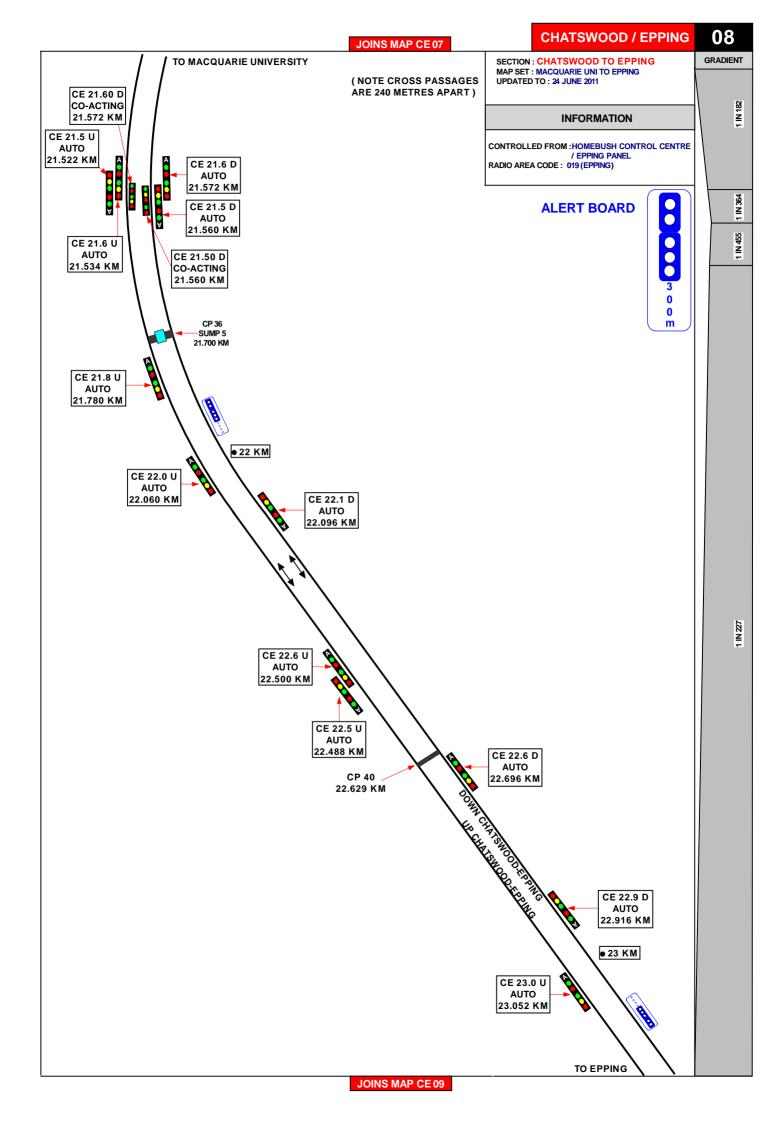
SECTION : CHATSWOOD TO EPPING MAP SET : NORTH RYDE TO MACQUARIE PARK UPDATED TO : 23 JUNE 2011

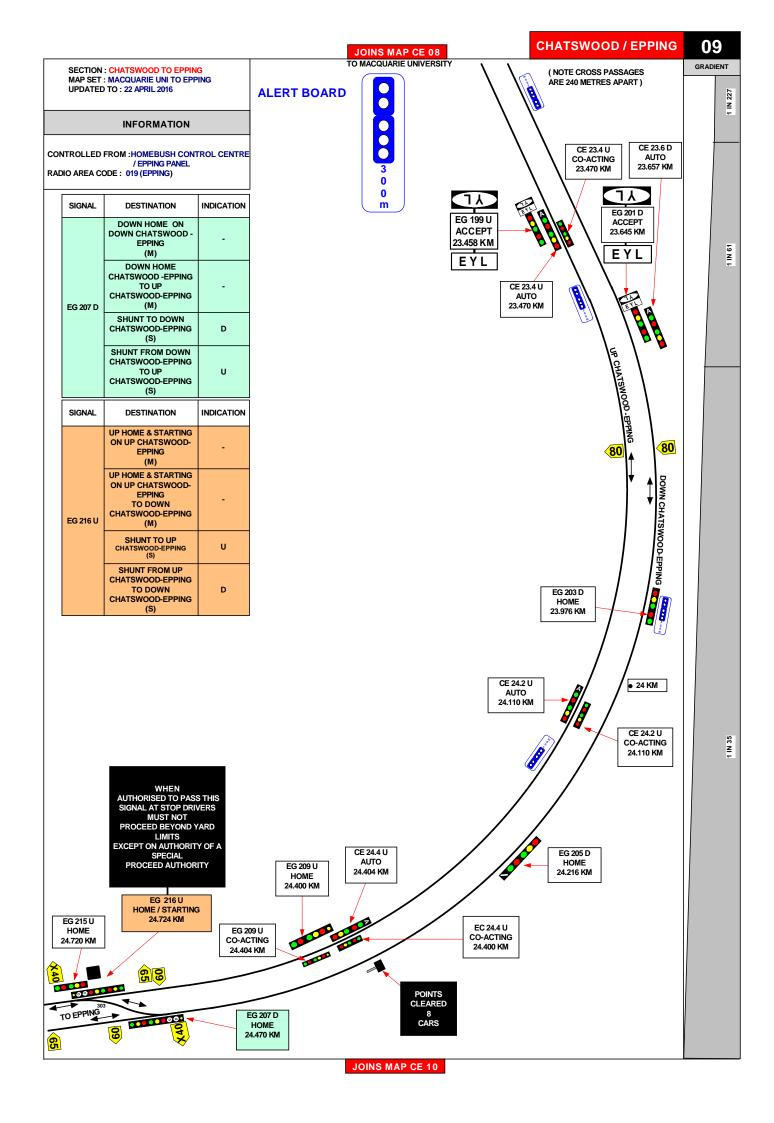
INFORMATION

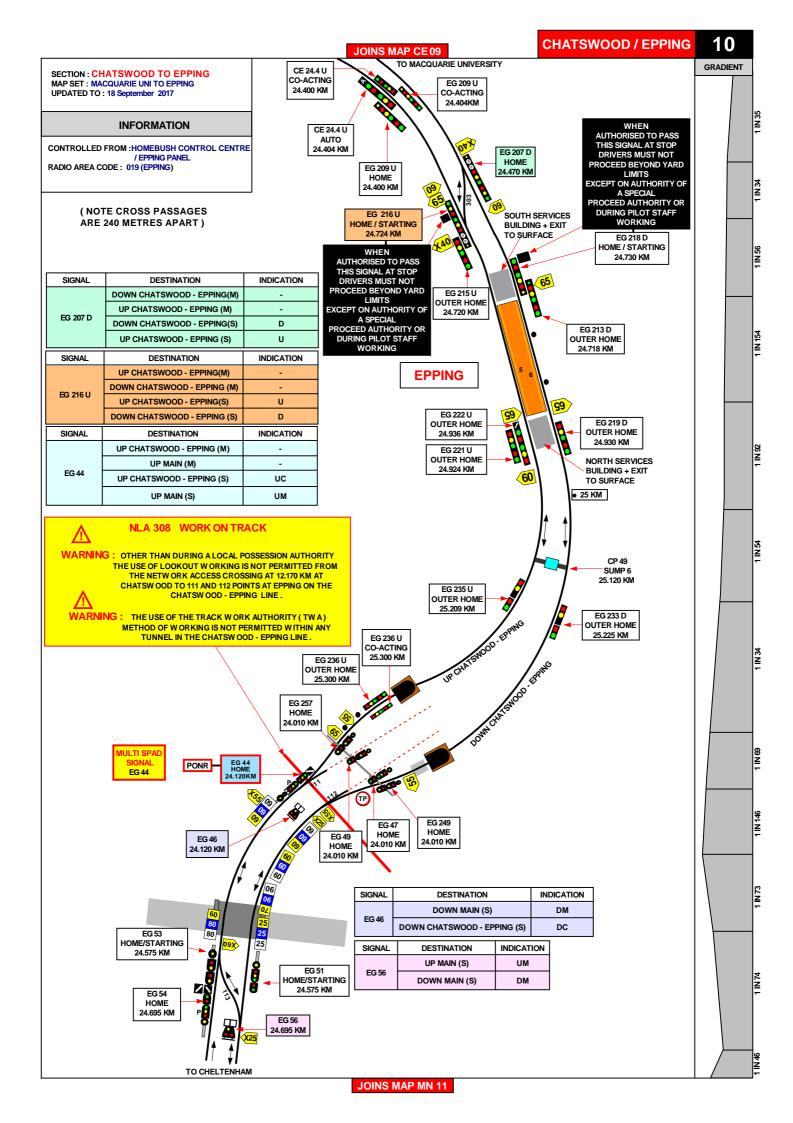
CONTROLLED FROM :HOMEBUSH CONTROL CENTRE / NORTH SHORE PANEL / EPPING PANEL RADIO AREA CODE : 016 (NORTH SHORE) 019 (EPPING)

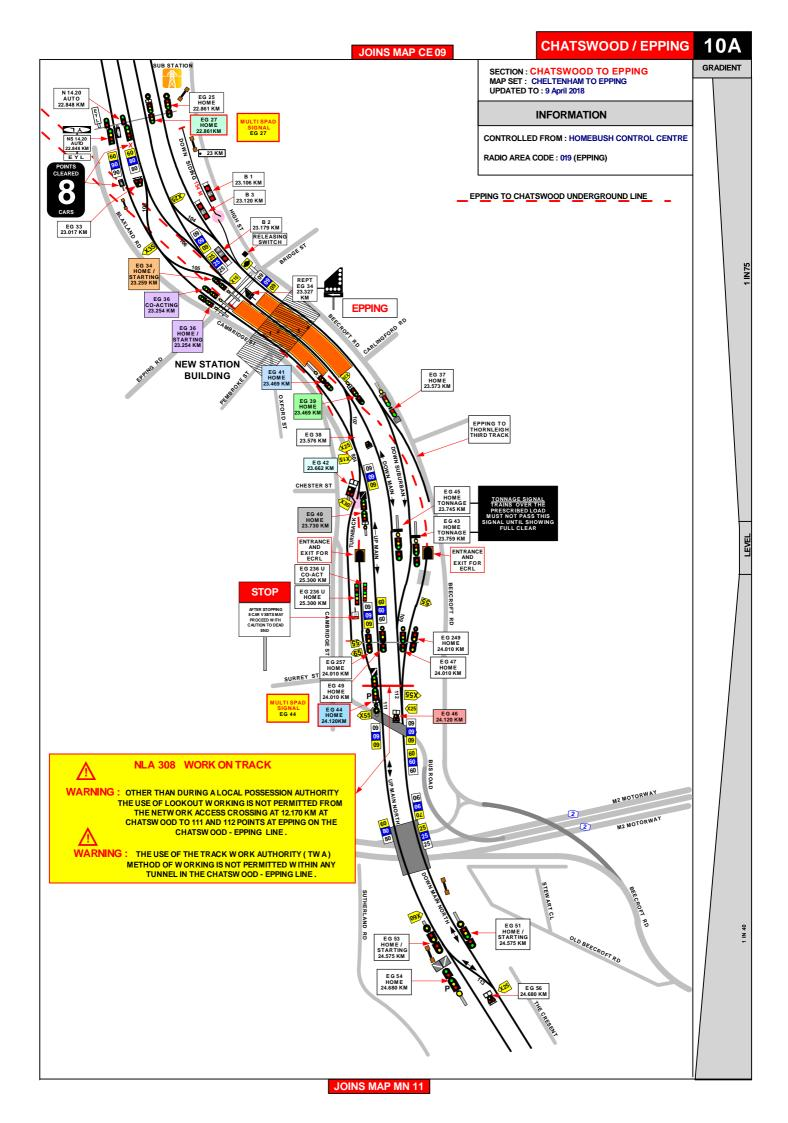
| SIGNAL | DESTINATION | INDICATION | |
|----------|---|------------|--|
| MP 39 U | DOWN HOME & STARTING ON UP CHATSWOOD-EPPING (M) | - | |
| | DOWN HOME & STARTING ON UP CHATSWOOD-EPPING TO DOWN CHATSWOOD-EPPING (M) | - | |
| | SHUNT ,DOWN DIERECTION ON UP CHATSWOOD-EPPING (S) | U | |
| | SHUNT FROM UP CHATSWOOD-EPPING TO DOWN CHATSWOOD-EPPING (S) | D | |
| SIGNAL | DESTINATION | INDICATION | |
| MP 42 D | UP HOME & STARTING ON DOWN CHATSWOOD-EPPING (M) | - | |
| | UP HOME & STARTING ON DOWN CHATSWOOD-EPPING TO UP CHATSWOOD-EPPING (M) | - | |
| 111 42 0 | SHUNT ,UP DIRECTION ON DOWN CHATSWOOD-EPPING (S) | D | |
| | SHUNT FROM DOWN CHATSWOOD-EPPING TO UP CHATSWOOD-EPPING (S) | U | |











| SIGNAL | DESTINATION | INDICATION | SIGNAL | DESTINATION | INDICATION |
|-------------------------|--------------------------------|------------|--------|-----------------|------------|
| EC 25 | DOWN SUBURBAN (M) | - | | DOWN MAIN (M) | - |
| | DOWN SUBURBAN (S) | - | EC 45 | DOWN MAIN (S) | - |
| SIGNAL | DESTINATION | INDICATION | SIGNAL | DESTINATION | INDICATION |
| EC 27 | DOWN SUBURBAN (M) | - | | DOWN MAIN (M) | DM |
| | DOWN MAIN (M) | - | EC 46 | DOWN ECRL (S) | DC |
| | DOWN SUBURBAN (S) | DS | SIGNAL | DESTINATION | INDICATION |
| | DOWN MAIN (S) | DM | | DOWN MAIN (M) | - |
| SIGNAL | DESTINATION | INDICATION | EC 47 | DOWN MAIN (S) - | |
| OIGHAL | UP SUBURBAN (M) | - | SIGNAL | | |
| EG 34 | UP MAIN (M) | - | SIGNAL | DESTINATION | INDICATION |
| L0 34 | UP SUBURBAN (S) | US | EC 49 | UP MAIN (M) | - |
| | UP MAIN (S) | UM | | UP MAIN (S) | - |
| SIGNAL | DESTINATION | INDICATION | SIGNAL | DESTINATION | INDICATION |
| EG 36 | UP SUBURBAN (M) UP MAIN (M) | - | | DOWN MAIN (M) | - |
| + EG 36 CO-ACTING | UP SUBURBAN (S) | US | EC 51 | DOWN MAIN (S) | |
| | UP MAIN (S) | UM | SIGNAL | DESTINATION | |
| SIGNAL | DESTINATION | INDICATION | SIGNAL | | INDICATION |
| | DOWN MAIN (M) | - | EC 53 | DOWN MAIN (M) | - |
| 50.00 | DOWN MAIN (S) | DM | | DOWN MAIN (S) | - |
| EC 39 | UP MAIN (S) | UM | SIGNAL | DESTINATION | INDICATION |
| | TURNBACK SIDING (S) | TS | EC 54 | UP MAIN (M) | - |
| SIGNAL | DESTINATION | INDICATION | | UP MAIN (S) | · · |
| | UP MAIN (M) | - | SIGNAL | DESTINATION | INDICATION |
| | DOWN MAIN (M) | - | EG 56 | UP MAIN (S) | UM |
| EC 40 | UP MAIN (S) | UM | | DOWN MAIN (S) | DM |
| ľ | DOWN MAIN (S) | DM | | | |
| SIGNAL | DESTINATION | INDICATION | | | |
| | UP MAIN (M) | - | | | |
| EC 41 | UP MAIN (S) | UM | | | |
| | TURNBACK SIDING (S) | TS | | | |
| SIGNAL | DESTINATION | INDICATION | | | |
| EC 42 | UP MAIN (S) | UM | | | |
| | DOWN MAIN (S) | DM | | | |
| SIGNAL | DESTINATION | INDICATION | | | |
| | UP MAIN (S) | - | | | |
| EC 43 | DOWN MAIN (S) | - | | | |
| SIGNAL | DESTINATION | INDICATION | | | |
| | UP ECRL (M) | - | | | |
| | UP MAIN (M) | - | | | |
| EG 44 | UP ECRL (S) | UC | | | |
| - | | | | | |
| | UP MAIN (S) | UM | | | |

CHATSWOOD / EPPING 10B

SECTION : CHATSWOOD TO EPPING MAP SET : EPPING STATION UPDATED TO : 22 APRIL 2016

INFORMATION

CONTROLLED FROM : HOMEBUSH CONTROL CENTRE

RADIO AREA CODE : 019 (EPPING)

NLA 308 WORK ON TRACK

WARNING: OTHER THAN DURING A LOCAL POSSESSION AUTHORITY THE USE OF LOOKOUT W ORKING IS NOT PERMITTED FROM THE NETW ORK ACCESS CROSSING AT 12.170 KM AT CHATSW OOD TO 111 AND 112 POINTS AT EPPING ON THE CHATSW OOD - EPPING LINE.

WARNING: THE USE OF THE TRACK WORK AUTHORITY (TW A) METHOD OF WORKING IS NOT PERMITTED WITHIN ANY TUNNEL IN THE CHATSW OOD - EPPING LINE.

TONNAGE SIGNAL TRAINS OVER THE PRESCRIBED LOAD MUST NOT PASS THIS SIGNAL UNTIL SHOWING FULL CLEAR

 \triangle

WHEN THIS SIGNAL IS AT STOP WAIT ONE MINUTE AND PROCEED CAUTIOUSLY TO NEXT SIGNAL

STOP

AFTER STOPPING 8 CAR V SETS MAY PROCEED W ITH CAUTION TO DEAD END